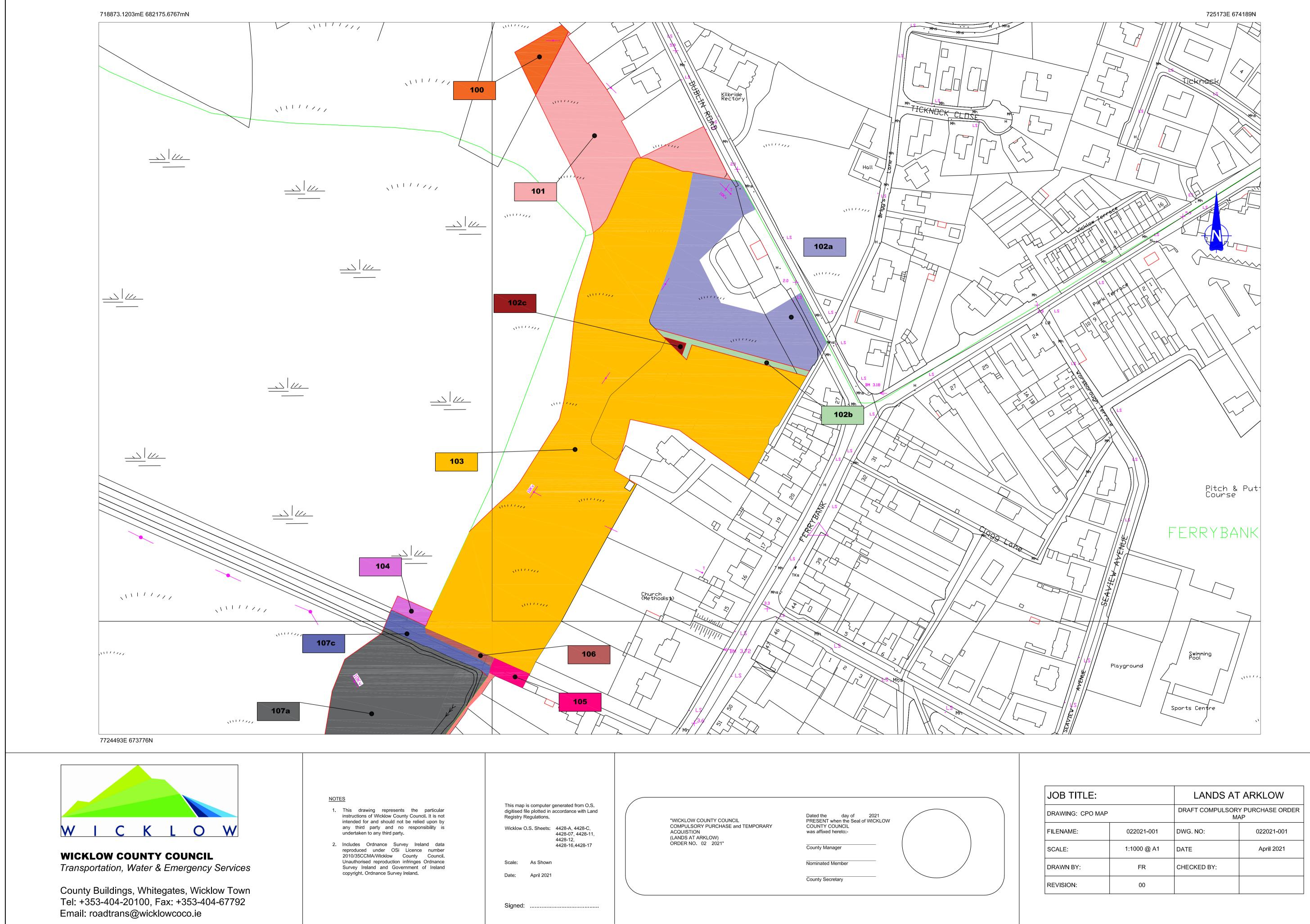
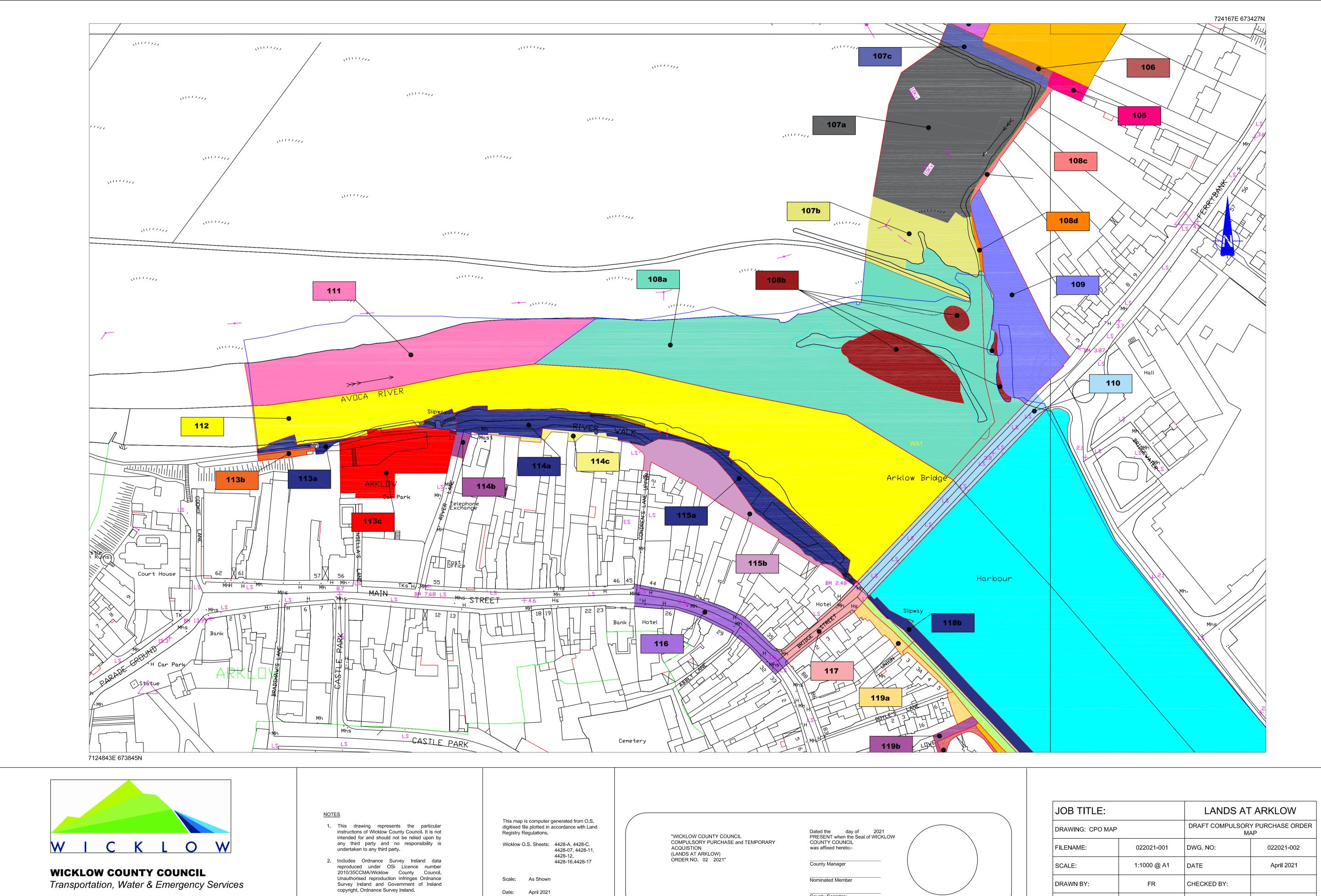
Appendix 17.1

Land-Take Assessment (CPO)



			 JOB TIT
ter generated from O.S. I in accordance with Land ns.	"WICKLOW COUNTY COUNCIL	Dated the day of 2021 PRESENT when the Seal of WICKLOW	DRAWING: C
ets: 4428-A, 4428-C, 4428-07, 4428-11, 4428-12,	COMPULSORY PURCHASE and TEMPORARY ACQUISTION (LANDS AT ARKLOW)	COUNTY COUNCIL was affixed hereto:-	FILENAME:
4428-16,4428-17	ORDER NO. 02 2021"	County Manager	SCALE:
own		Nominated Member	DRAWN BY:
021		County Secretary	REVISION:
			 L

TLE:		LANDS A	LANDS AT ARKLOW		
CPO MAP			DRAFT COMPULSORY PURCHASE ORDER MAP		
:	022021-001	DWG. NO:	022021-001		
	1:1000 @ A1	DATE	April 2021		
Y:	FR	CHECKED BY:			
:	00				



Transportation, Water & Emergency Services

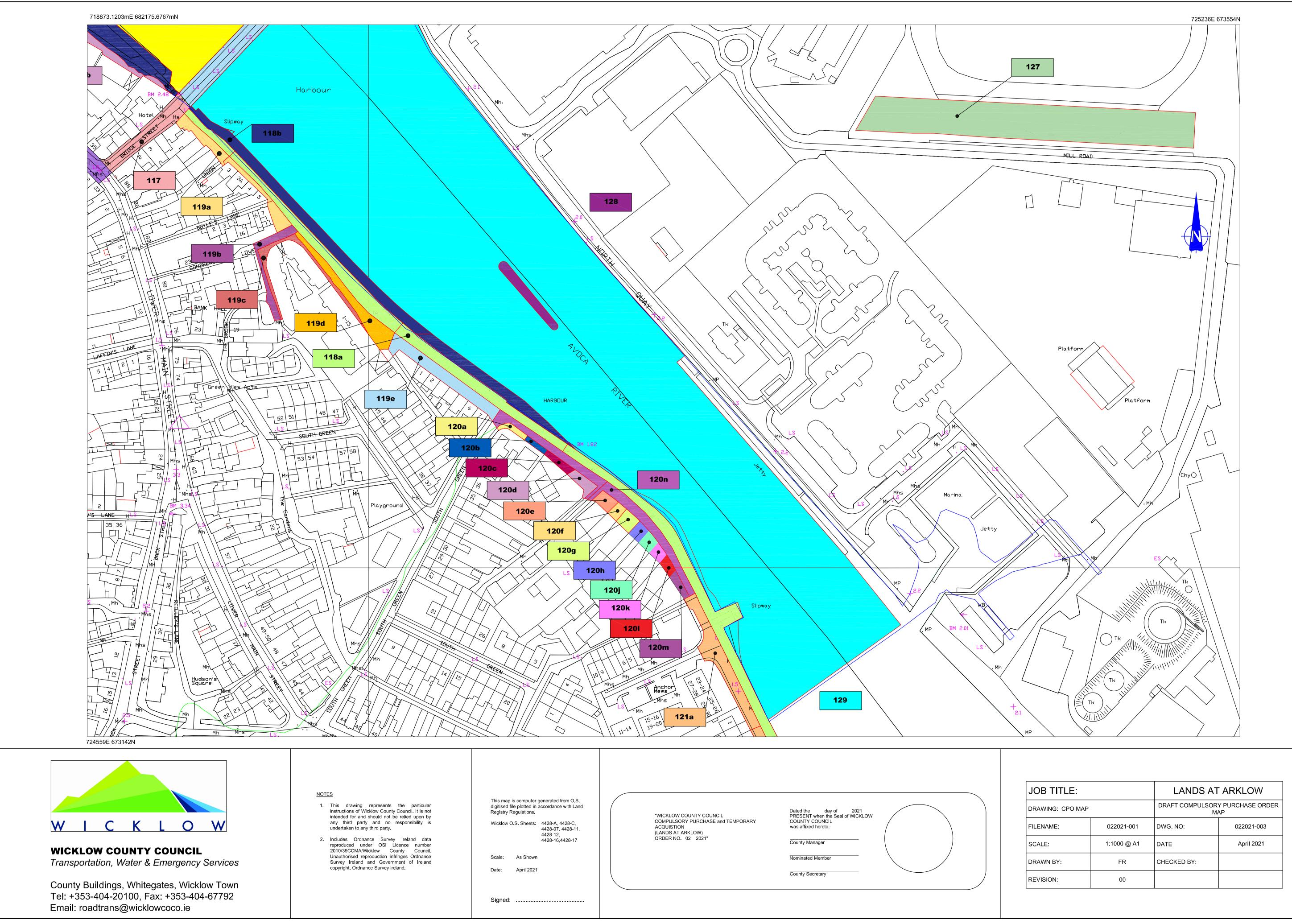
County Buildings, Whitegates, Wicklow Town Tel: +353-404-20100, Fax: +353-404-67792 Email: roadtrans@wicklowcoco.ie

Date: April 2021

County Secretary

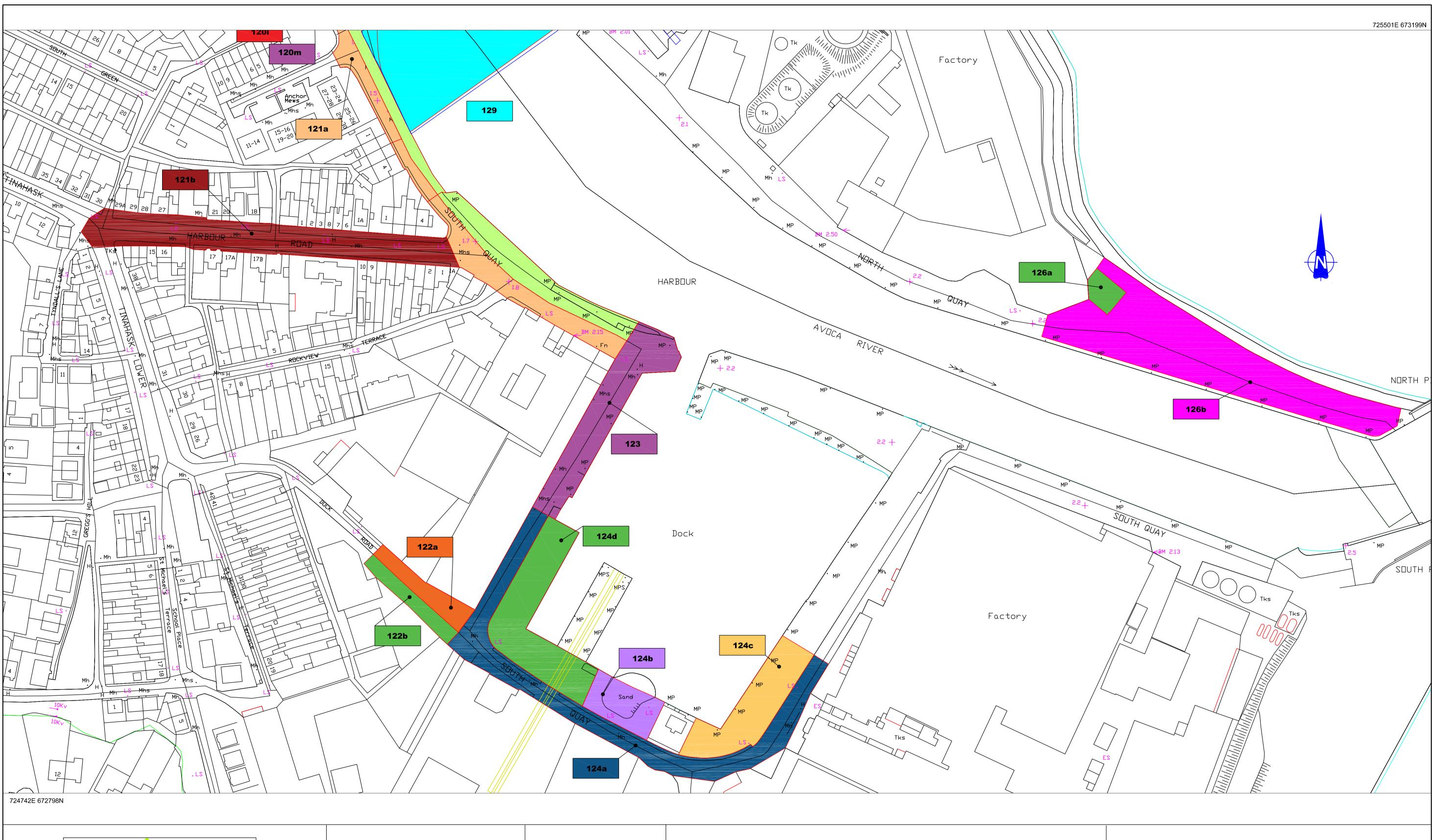
REVISION:


TLE:		LANDS A	LANDS AT ARKLOW		
CPO MAP			DRAFT COMPULSORY PURCHASE ORDER MAP		
:	022021-001	DWG. NO:	022021-002		
	1:1000 @ A1	DATE	April 2021		
Y :	FR	CHECKED BY:			
	00				





TLE:		LANDS A	LANDS AT ARKLOW		
CPO MAP			DRAFT COMPULSORY PURCHASE ORDER MAP		
:	022021-001	DWG. NO:	022021-003		
	1:1000 @ A1	DATE	April 2021		
/ :	FR	CHECKED BY:			
	00				





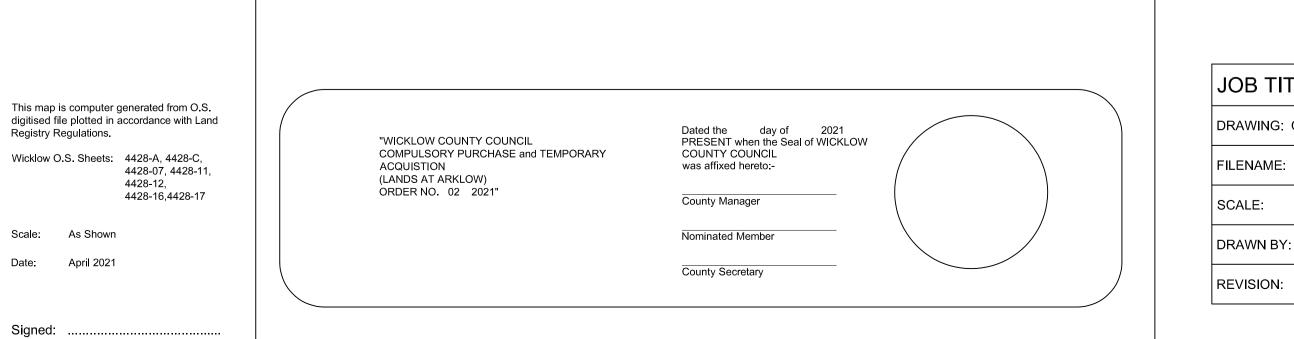
WICKLOW COUNTY COUNCIL Transportation, Water & Emergency Services

County Buildings, Whitegates, Wicklow Town Tel: +353-404-20100, Fax: +353-404-67792 Email: roadtrans@wicklowcoco.ie

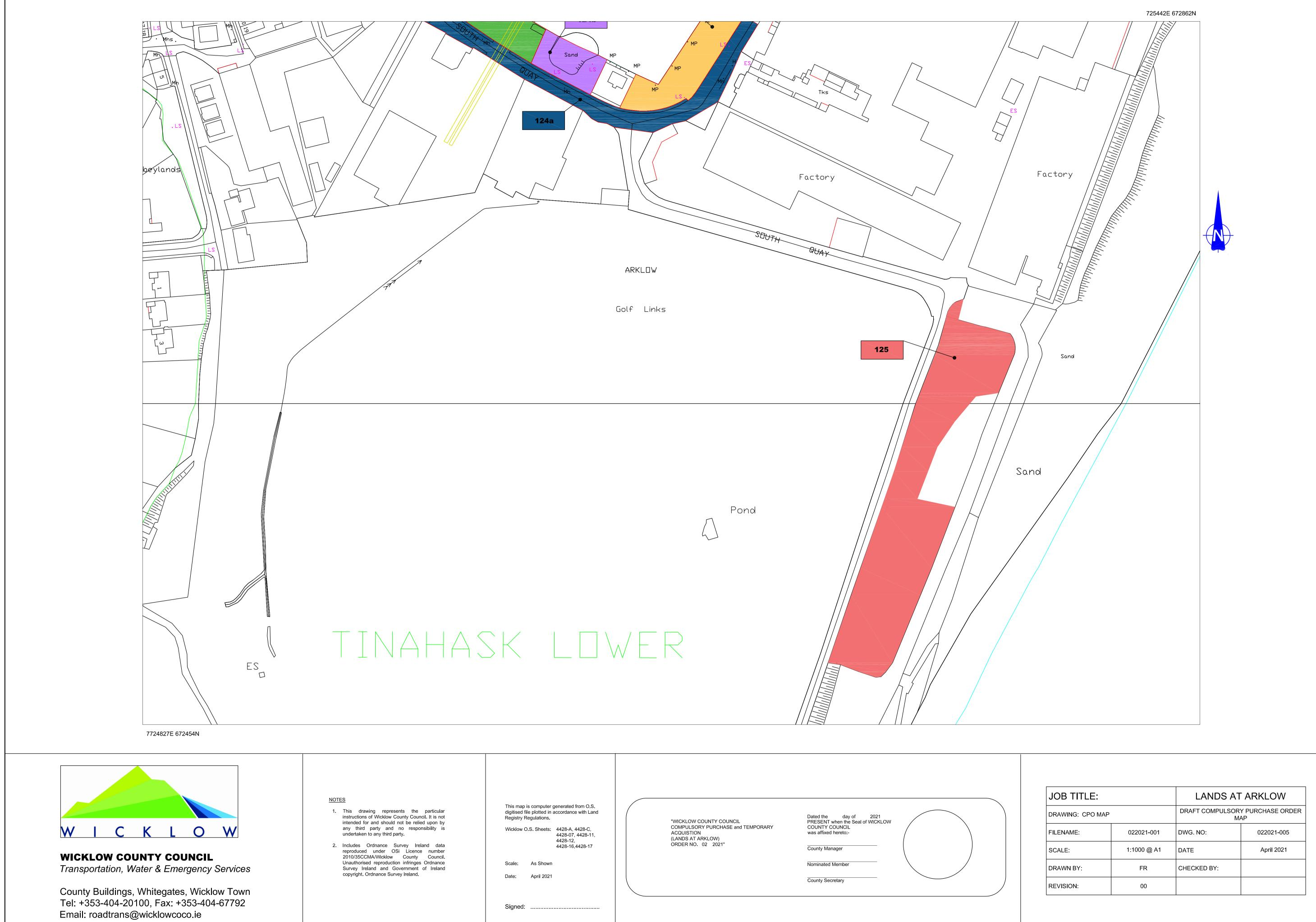
NOTES

- This drawing represents the particular instructions of Wicklow County Council. It is not intended for and should not be relied upon by any third party and no responsibility is undertaken to any third party.
- Includes Ordnance Survey Ireland data reproduced under OSi Licence number 2010/35CCMA/Wicklow County Council. Unauthorised reproduction infringes Ordnance Survey Ireland and Government of Ireland convision Ordnance Survey Ireland copyright. Ordnance Survey Ireland.

Scale: As Shown



TLE:		LANDS AT	LANDS AT ARKLOW		
CPO MAP		DRAFT COMPULSORY PURCHASE ORDER MAP			
:	022021-001	DWG. NO:	022021-004		
	1:1000 @ A1	DATE	April 2021		
(:	FR	CHECKED BY:			
	00				



TLE:		LANDS AT	LANDS AT ARKLOW		
CPO MAP			DRAFT COMPULSORY PURCHASE ORDER MAP		
:	022021-001	DWG. NO:	022021-005		
	1:1000 @ A1	DATE	April 2021		
(:	FR	CHECKED BY:			
	00				

Ownership	Map.	Townland	Description of Property	Likely Sign	nificant Effect
	No.			Construc tion	Operation
	105	Ferrybank	Area known as " The Avenue"		O essentially represents WCC acquiring their own land, a neutral
	108a	Marsh	Avoca River	effect on property ownership is identified during the construction and operational phase of the proposed scheme.	
	108c	Marsh	Drainage Ditch		
	116	Arklow	Main Street	1	
	117	Arklow	Bridge Street	1	
WCC	123	Tinahask Lower	The Dock		
	124a	Tinahask Lower	South Quay		
	124b	Tinahask Lower	South Quay		
	124c	Tinahask Lower	South Quay	1	
	124d	Tinahask Lower	South Quay	1	
	127	Ferrybank	Off Mill Road Sports Ground	1	
WCC	108b	Marsh	Avoca River	This CPO	represents acquisition of land and/or reclamation of foreshore
Local 1	110	Avoca River	Arklow Bridge	belonging to the listed landowners to facilitate the development of various elements of the proposed scheme. A permanent slight negative effect on property ownership is therefore identified during construction and operation	
	118b	Arklow/Tinahask Lower	South Quay/Foreshore		
Government and	126b	Ferrybank	North Pier		
Heritage	128	Avoca River	Foreshore Avoca River		
WCC	121b	Tinahask Lower	Harbour Road		represents acquisition of land belonging to the listed landowners to
	121a	Tinahask Lower	South Quay	facilitate co	onstruction and operation of the proposed scheme.
Irish Water	120n	Tinahask Lower	South Quay	Following acquisition of this land-parcel, the access rights of Irish Water be maintained. An imperceptible effect on Irish Waters property ownersh therefore identified.	
	120m	Tinahask Lower	South Quay		
	102I	Tinahask Lower	South Quay		
	120k	Tinahask Lower	South Quay	therefore to	dentified.
	120j	Tinahask Lower	South Quay		
	120h	Tinahask Lower	South Quay		
	120g	Tinahask Lower	South Quay		
	120f	Tinahask Lower	South Quay		
	120e	Tinahask Lower	South Quay		
	120d	Tinahask Lower	South Quay		
	120c	Tinahask Lower	South Quay		
	120b	Tinahask Lower	South Quay		

Ownership	Map.	Townland	Description of Property	Likely Sign	nificant Effect
	No.			Construc	Operation
				tion	
	120a	Arklow/Tinahask Lower	South Quay		
	122a	Tinahask Lower	Dock Road		
	122b	Tinahask Lower	Dock Road		
	119e	Arklow/Tinahask Lower	South Quay		
	119d	Arklow	South Quay		
	119b	Arklow	Condrens Lane Lower		
	119a	Arklow	South Quay	1	
	115b	Arklow	Foreshore/Avoca River		
	114c	Arklow	River Walk		
	114b	Arklow	River Walk	1	
	112	Avoca River	Avoca River	1	
WCC	118a	Arklow/Tinahask Lower	South Quay	This CPO 1	represents acquisition of land and/or reclamation of foreshore
	118b	Arklow/Tinahask Lower	South Quay/Foreshore	belonging to the listed landowners to facilitate the development of var	
Dep of Housing,	115a	Arklow	Quayside		f the proposed scheme. A permanent slight negative effect on
Local	114a	Arklow	River Walk	property ov	wnership is therefore identified during construction and operation.
Government and	113c	Arklow	Main Street Car Park	T .11.	······································
Heritage	113b	Arklow/Avoca River	Riverbank/Foreshore		acquisition of this land-parcel, the access rights of Irish Water will ned. An imperceptible effect on Irish Waters property ownership is
Irish Water	113a	Arklow/Avoca River	Riverbank/Foreshore	therefore id	
	129	Avoca River	Avoca River	therefore it	ionuneu.
WCC	126a	Ferrybank	North Pier		represents acquisition of land belonging to the listed landowners to
Dep of Housing,					e construction of SC 5. Access to this site will be impacted as a
Local					e use of Site Compound (SC) during construction. A permanent
Government and					egative effect on property ownership is therefore identified during
Heritage					nstruction and operational phase of the proposed development
Private	125	Tinahask Lower	South Beach		represents acquisition of land belonging to the listed landowners to
Landowner					e development of SC6. A permanent moderate negative effect on
WCC					vnership is therefore identified during both the construction and phase of the proposed development.
Private	119c	Arklow	Condrens Lane Lower/South	This CPO 1	represents acquisition of land belonging to the listed landowners to
Landowner			Quay		e drainage works related to the proposed scheme. A permanent
Irish Water					egative effect on property ownership is therefore identified during
				both the co	nstruction and operational phase of the proposed development.

Ownership	Map.	Townland	Description of Property	Likely Significant Effect
	No.			Construc Operation
				Following acquisition of this land-parcel, the access rights of Irish Water will be maintained. An imperceptible effect on Irish Waters property ownership is therefore identified.
Coillte Dep. Housing, Local Government and Heritage	111	Avoca River	Avoca River	This CPO represents acquisition of land belonging to the listed landowners to facilitate the construction and operation of the proposed scheme. A permanent slight negative effect on property ownership is therefore identified during both the construction and operational phase of the proposed development.
Private Landowner Dep. Housing, Local Government and Heritage Irish Water	109	Ferrybank	Marsh/Scrubland	This CPO represents acquisition of land belonging to the listed landowners to facilitate construction and operation of the proposed scheme. A permanent moderate negative effect on property ownership is therefore identified during both the construction and operational phase of the proposed development. It is understood that this land-parcel has been acquired by Irish Water to facilitate construction of the Arklow WwTP project. As per the MoU between Irish Water and WCC (see Appendix 2.1) appropriate arrangements will be made with regards access to, and use of, this land parcel during the construction phase of both projects. A temporary slight negative effect on Irish Waters property ownership is therefore identified.
Private Landowner WCC Dep. Housing, Local Government and Heritage	108d	Marsh	Drainage Ditch	This CPO represents acquisition of land belonging to the listed landowner to facilitate construction works. In addition, it relates to the removal of an existing overground pipeline at this location. A permanent significant negative effect on property ownership is therefore identified during both the construction and operational phase of the proposed development.
Private Landowners WCC	107c	Marsh	Area known as " The Avenue"	This CPO represents acquisition of land belonging to the listed landowner to facilitate construction works. In addition, it relates to the removal of an existing overground pipeline at this location. A permanent significant negative effect on property ownership is therefore identified during both the construction and operational phase of the proposed development.

Ownership	Map.	Townland	Description of Property	Likely Significant Effect
	No.			Construc Operation
Private Landowner WCC	107b	Marsh	Marsh/Scrubland	tion This CPO represents acquisition of land belonging to the listed landowner to facilitate construction and operation of the proposed scheme. In addition, it relates to the removal of an existing overground pipeline at this location. A permanent significant negative effect on property ownership is therefore identified during both the construction and operational phase of the proposed development.
Private Landowners WCC Dep. Housing, Local Government and Heritage	107a	Marsh	Marsh/Scrubland	This CPO represents acquisition of land belonging to the listed landowner to facilitate construction and operation of the proposed scheme. In addition, it relates to the removal of an existing overground pipeline at this location. A permanent significant negative effect on property ownership is therefore identified during both the construction and operational phase of the proposed development.
Private Landowner WCC	106	Ferrybank	Area known as " The Avenue"	This CPO represents acquisition of land belonging to the listed landowner to facilitate the construction and operation of the proposed scheme. A permanent moderate negative effect on property ownership is therefore identified during both the construction and operational phase of the proposed development.
Private Landowner	102c	Ferrybank	Marsh/Scrubland	This CPO represents acquisition of land belonging to the listed landowner to facilitate the construction and operation of the proposed scheme A permanent moderate negative effect on property ownership is therefore identified during both the construction and operational phase of the proposed development.
Private Landowner	103	Ferrybank	Marsh/Scrubland	This CPO represents acquisition of land belonging to the listed landowner to facilitate construction and operation of the proposed scheme. A permanent moderate negative effect on property ownership is therefore identified during both the construction and operational phase of the proposed development.
Private Landowner	104	Ferrybank	Marsh/Scrubland	This CPO represents acquisition of land belonging to the listed landowner to facilitate construction and operation of the proposed scheme. A permanent moderate negative effect on property ownership is therefore identified during both the construction and operational phase of the proposed development.
Private Landowner WCC	102b	Ferrybank	Marsh/Scrubland	This CPO represents acquisition of land belonging to the listed landowners to facilitate the development of SC 1. A permanent moderate negative effect on property ownership is therefore identified during both the construction and

Ownership	Map.	Townland	Description of Property	Likely Significant Effect
	No.			Construc Operation tion
Irish Water				operational phase of the proposed development. Following acquisition of this land-parcel, the access rights of Irish Water will be maintained. An imperceptible effect on Irish Waters property ownership is therefore identified.
Private Landowner	102a	Ferrybank	Marsh/Scrubland	This CPO represents acquisition of a portion of land belonging to the listed landowners to facilitate the development of SC1. A permanent moderate negative effect on property ownership is therefore identified during both the construction and operational phase of the proposed development.
Private Landowner	101	Ticknock/Ferrybank	Marsh/Scrubland	This CPO represents acquisition of a portion of land belonging to the listed landowner to facilitate construction and operation of the proposed scheme. A permanent moderate negative effect on property ownership is therefore identified during both the construction and operational phase of the proposed development.
Private Landowner	100	Ticknock	Open Space/Community and Education	This CPO represents acquisition of a portion of land belonging to the listed landowners to facilitate construction and operation of the proposed scheme. A permanent moderate negative effect on property ownership is therefore identified during both the construction and operational phase of the proposed development.